OFFICE SPACE AVAILABLE GAUGHAN

437 - 6,546 SF

NORTHTOWN FINANCIAL PLAZA 200 COON RAPIDS BLVD COON RAPIDS, MN 55433



DAN HEBERT Senior VP of Commercial Accounts 651.255.5558 DanHebert@GaughanCompanies.com

WWW.GAUGHANCOMPANIES.COM

EXECUTIVE SUMMARY 200 COON RAPIDS BLVD, COON RAPIDS, MN 55433



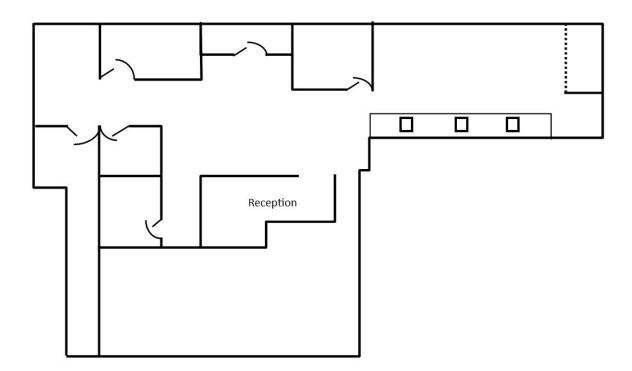
OFFERING SUMMARY		PROPERTY HIGHLIGHTS		
Available SF:	437 - 6,546 SF	Premier North Central Office Building		
		High Visibility Location off Coon Rapids Boulevard		
Lease Rate:	Negotiable	• Quick Access to Hwy's 10, 610, I - 694 and I - 35W		
		Class A Type Finishes, Featuring New HVAC		
		Abundant Parking in Surrounding Lot		
		Common Area Break Room		
Building Size:	54,995 SF	Close Proximity to: The New Northtown Mall, Allina Medical Clinic, Area		
		Hotels and Restaurants		
		 Current Tenants Include: Northeast Bank, Advantage Resourcing, 		
2019 CAM/Taxes:	\$11.13	Prostaff Personnel Services, Barna, Guzy & Steffen and Capitas		
		Financial		
		Utilities Included in Rent		

GAUGHAN

FLOOR PLANS-220 200 COON RAPIDS BLVD, COON RAPIDS, MN 55433



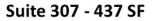
Suite 220 - 2,355 SF

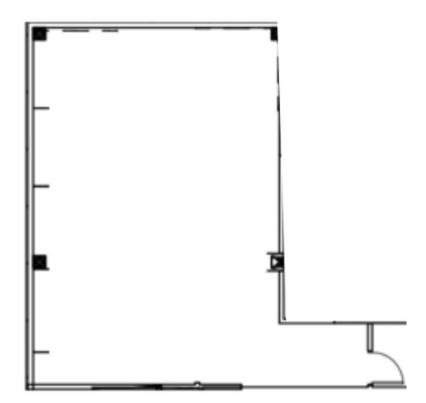


GAUGHAN

FLOOR PLANS - 307 200 COON RAPIDS BLVD, COON RAPIDS, MN 55433



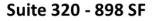


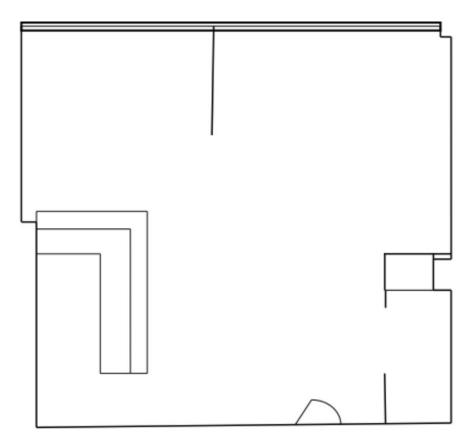


GAUGHAN

FLOOR PLANS - 320 200 COON RAPIDS BLVD, COON RAPIDS, MN 55433

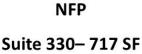


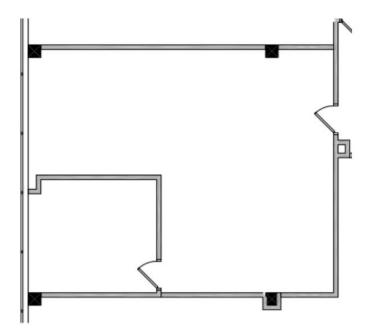




GAUGHAN

FLOOR PLANS - 330 200 COON RAPIDS BLVD, COON RAPIDS, MN 55433

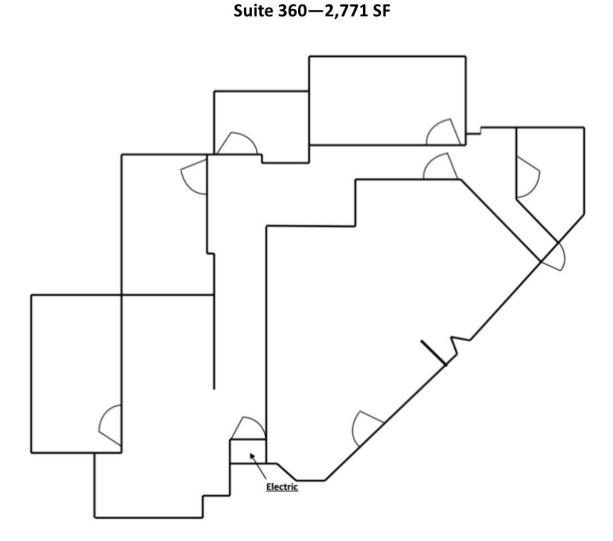




GAUGHAN

FLOOR PLANS- 360 200 COON RAPIDS BLVD, COON RAPIDS, MN 55433

NFP



GAUGHAN

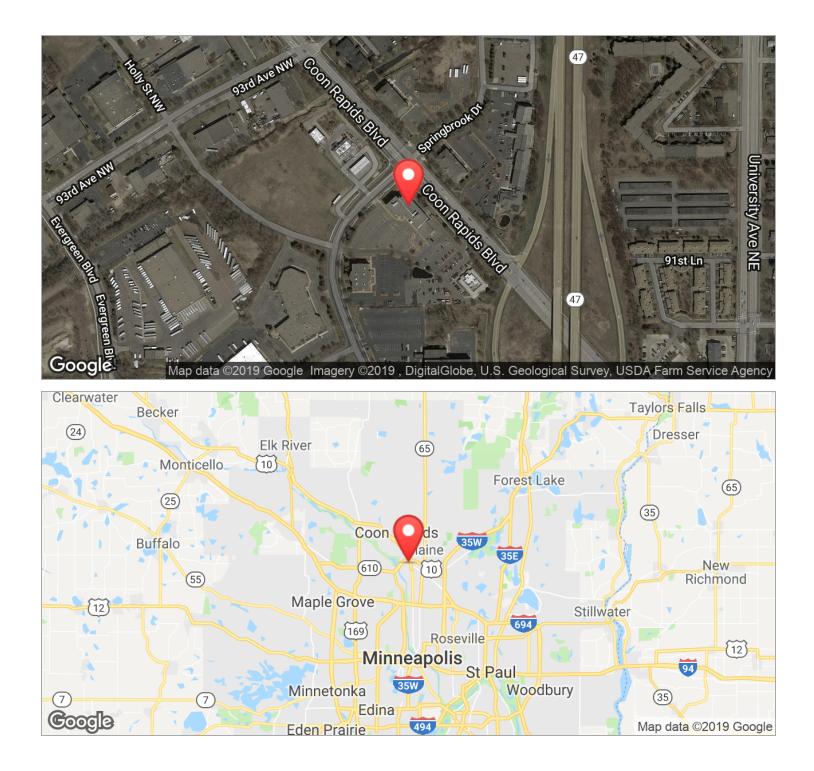
RETAILER MAP 200 COON RAPIDS BLVD, COON RAPIDS, MN 55433



Map data ©2019 Google Imagery ©2019 , DigitalGlobe, U.S. Geological Survey, USDA Farm Service Agency

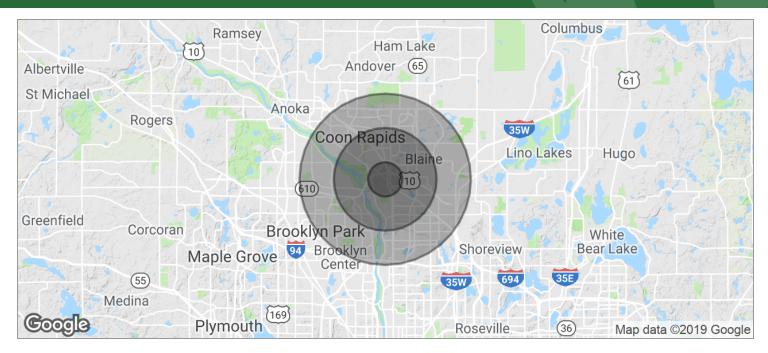
GAUGHAN

LOCATION MAPS 200 COON RAPIDS BLVD, COON RAPIDS, MN 55433



GAUGHAN

DEMOGRAPHICS MAP 200 COON RAPIDS BLVD, COON RAPIDS, MN 55433



POPULATION	1 MILE	3 MILES	5 MILES	
TOTAL POPULATION	6,684	76,650	210,000	
MEDIAN AGE	35.3	37.6	36.5	
MEDIAN AGE (MALE)	34.1	36.1	35.5	
MEDIAN AGE (FEMALE)	35.9	39.0	37.3	
HOUSEHOLDS & INCOME	1 MILE	3 MILES	5 MILES	
TOTAL HOUSEHOLDS	2,648	30,085	79,825	
# OF PERSONS PER HH	2.5	2.5	2.6	
AVERAGE HH INCOME	\$63,689	\$69,468	\$72,326	
AVERAGE HOUSE VALUE	\$182,231	\$201,641	\$224,782	
RACE	1 MILE	3 MILES	5 MILES	
% WHITE	82.5%	82.3%	77.5%	
% BLACK	5.9%	5.4%	8.6%	
% ASIAN	3.8%	6.0%	8.1%	
% HAWAIIAN	0.0%	0.0%	0.0%	
% INDIAN	0.6%	0.6%	0.7%	
% OTHER	5.0%	2.6%	1.9%	
ETHNICITY	1 MILE	3 MILES	5 MILES	
% HISPANIC	6.9%	4.1%	4.2%	

* Demographic data derived from 2010 US Census

